# THE INTEGRATED GEOSPATIAL INFORMATION FRAMEWORK : IMPLEMENTATION IN GUYANA

DISSEMINATING THE INTEGRATED FRAMEWORK OF GEOSPATIAL INFORMATION. USES AND APPLICATIONS IN CHILE



Q



12 SEPTEMBER 2019 SANTIAGO, CHILE







## **GREETINGS FROM GUYANA!!!**

- We live on the same continent! • Population: 779,000 (2018)\*
- Official Language: English
- Total Area: 215,000 km<sup>2</sup>
- Per Capita Income: US\$4,635 (2018)\*
- Traditional Economic Base:
  - Agriculture
  - Forestry
  - Mining

Source: World Bank, 2018

- Emerging Oil Economy
- On a Green State Trajectory







## NATIONAL PASTIMES CRICKET







FOOTBALL



REPUBLIC DAY CELEBRATIONS (2019 – 49<sup>TH</sup> YEAR AS REPUBLIC)

0

# OUTLINE - IMPLEMENTATION OF THE IGIF IN GUYANA

#### $_{\odot}$ 1. background and context

- 1. Political Commitment to Sustainable Development (Political Support)
- 2. Mandate of Guyana Lands and Surveys Commission (Institutional Champion)
- 3. Sustainable Land Development and Management (SLDM) Project (Assisted Execution)
- 2. TOWARDS IMPLEMENTATION OF IGIF IN GUYANA
  - 1. National Geospatial Policy
  - 2. NSDI Action Plan Methodology and Content

### 3. IMPLEMENTATION STATUS OF THE IGIF

1. Overview

 $\bigcirc$ 

- 2. Strategic Pathways 1-9
- 4. REFLECTIONS ON IGIF EXPERIENCE TO-DATE

## THE INTEGRATED GEOSPATIAL INFORMATION FRAMEWORK : **IMPLEMENTATION IN GUYANA**

SOME CONTEXT

 $\mathbf{n}$ 

 $\square$ 

# CONTEXT: 1. POLITICAL COMMITMENT TO SUSTAINABLE OF DEVELOPMENT




The Green State Development Strategy (GSDS):
 Vision 2040 is Guyana's 20-year, national development policy that reflects the guiding vision and principles of the 'green agenda'
 The Strategy promotes 3 key messages:

- Sustainably manage natural resource wealth;
- Support economic resilience; and
- · Build human capital and institutional capacity.

SUSTAINABLE DEVELOPMENT GCALS

**VISION2040** 





National Protected Areas System 2016



## CONTEXT: 2. MANDATED LEAD GEOSPATIAL AGENCY -GUYANA LANDS & SURVEYS COMMISSION (GLSC)

- •Under the Guyana Lands and Surveys Commission Act of 1999, GLSC is legally mandated:
  - To have charge of and act as guardian over all public lands, rivers and creeks of Guyana;
  - To function as Guyana's -
    - National Mapping and Geospatial Agency
    - National Surveying and Cadaster Authority
    - National Public Land Administration Agency (Land Tenure administration, Land Use Planning, Land Development, Land Valuation)
    - Lead Agency Liaison among land agencies
    - Advisor to Government on geospatial related Policy
  - "To formulate policy on geographic and land information and set standards in relation to digital data, establish the framework for a national network of geographic information systems and develop and maintain a parcel-based land information
    System;" Function (n) Section 4 (1) of the GLSC Act 15 of 1999 / Cap. 59:05



## CONTEXT: GLSC'S NATIONAL GEOSPATIAL INFORMATION SYSTEM CONCEPT MODEL

## Cadastral Plans GIS enabled Link Land Title Register (LMS + rights, responsibilities, restrictions) Digital Cadastre Database (DCDB)

# Model (first developed in 2016) adapted for GLSC's context from the following sources:

1. Enemark, S. (2007, April). Integrated Land-Use Management for Sustainable Development. International Federation of Surveyors, Article of the Month.

Snatial data

- 2. Enemark, S., Williamson, I., & Wallace, J. (2005, December). Building Modern Land Adminstration Systems in Modern Economies. Spatial Science, 50(2), 51-68.
- 3. Henzel, J. P. (2016). Improving Ease of Doing Business in Guyana. World Bank Mission to Guyana to Assess ICT Readiness, Trade & Competitiveness. World Bank.
- 4. International Federation of Surveyors. (2014). Cadastre 2014 and Beyond. (D. Steudler, Ed.) Copenhagen, Denmark: International Federation of Surveyors.
- 5. Williamson, I. (2008, April). Using Cadastres to Support Sustainable Development. International Federation of Surveyors, Article of the Month.



## **CONTEXT:** Geospatial Information Development in Guyana



## CONTEXT: 3. SLDM PROJECT -MAINSTREAMING SUSTAINABLE LAND DEVELOPMENT AND MANAGEMENT IN THE CO-OPERATIVE REPUBLIC OF GUYANA



 $\bigcirc$ 

**Executing Agency:** 

Implementing Partner:

Source of Financing:

Project Period:

Guyana Lands & Surveys Commission on behalf of the Government of Guyana

United Nations Food and Agriculture Office (UNFAO)

Performance-based payments for avoided deforestation received from Kingdom of Norway under the Guyana REDD+ Investment Fund (GRIF)

Mid 2017- Mid 2021 (4 years)


#### **Indicative Outcomes**

**Outcome 1:** Sustainable Land Development and Management (SLDM) Mainstreamed In Policy, Institutional and Governance Mechanisms to Prevent Degradation and Restore Degraded Lands



**Outcome 2**: Strengthened Institutional and Human Capacity for Participatory and Integrated SLDM

**Outcome 3:** Local Governance Strengthened in 3 Regions for Implementing SLDM



Diapositiva 11

#### CD(6 SLDM

Cromeyer, Diego (RLCXD), 28-06-2019

## THE INTEGRATED GEOSPATIAL INFORMATION FRAMEWORK : **IMPLEMENTATION IN GUYANA**

TOWARDS IMPLEMENTATION OF THE IGIF IN GUYANA

# TOWARDS IGIF IMPLEMENTATION: NATIONAL GEOSPATIAL POLICY

• July 3-5, 2018 ECLAC Workshop in

Georgetown - Towards a National Geospatial Framework and Policy in Guyana

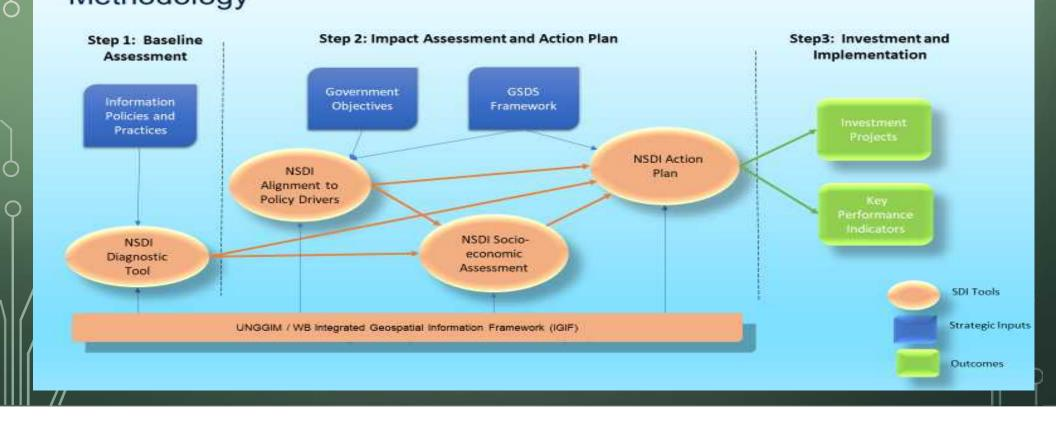
 5<sup>th</sup> iteration of National GIS Policy was reviewed using the IGIF Overarching Strategic Framework

Policy was revised and sent to GoG
 Cabinet in January 2019, where it is pending approval.




# OTOWARDS IGIF IMPLEMENTATION: NSDI ASSESSMENT METHODOLOGY WITH ACCOMPANYING ANALYTICAL TOOLS

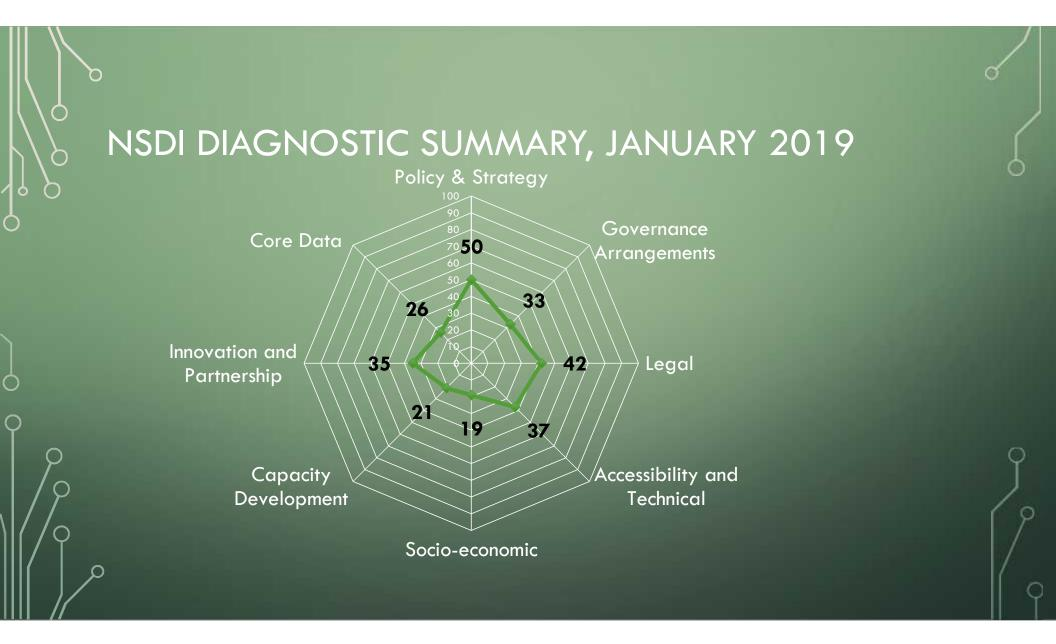
### Methodology



## **DELIVERABLES FROM ASSESSMENT METHODOLOGY AND TOOLS**

0





# NSDI ALIGNMENT TO POLICY DRIVERS

## Key Policy and Reference Documents

- Framework for the Green State Development Strategy (GSDS)

- Digital Governance Roadmap
- Guyana Energy Strategy
- SLDM Project Document
- National Action Plan (NAP) to combat Land Degradation
- National Land Use Plan
- SDGs

 $\square$ 

- Integrated Geospatial Information Framework (IGIF) Part 1
- ECLAC Geospatial Policy Consultation
- -World Bank ICT Assessment Report 2016
- And others...

## **Thematic Drivers for Investment**

- 1. Green State and Low Carbon Development
- 2. Sustainable Land Management
- 3. E-Government
- 4. Support for monitoring and reporting on Sustainable Development Goals
- 5.Climate change and disaster risk management
- **6.Environmental Management**
- 7. Improve Capacity and skills of Human Resources
- 8. Managing Economic Growth

### Geospatial Use Cases

	Theme	No. of Use Cases (Investment Priority)				
ŧ	1	3 (M x2, L x1)				
'	2	5 (H ×5)				
	3	4 (H x3, M x1)				
	4	2 (H x2)				
	5	3 (H x2, M x1)				
	6	2 (M x2)				
	7	4 (H x2, M x2)				
	8	5 (H x5)				

# QUANTIFIED MARKET IMPACTS

 $\square$ 

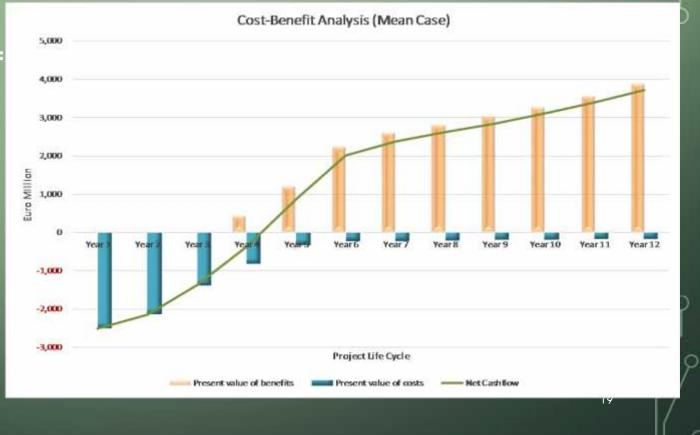
Ref	Impact	Evidence	Methodology	Net Undiscounted Value of Impacts (US\$)
1	Improved National Geospatial Data Sharing	Usage assessment	Multiplier effect of information sharing	5.2 million
2	Land Market Growth	Comparable studies	Benefits transfer from Bulgarian Study	5.7 million
3	Increasing Revenue from Leasing of State Land	Current revenues plus expert opinion	Business process modelling	3.3 million
4	New Geospatial Products and Services	Global Study	Scaling based on size and maturity of Guyanese economy	15.9 million
5	Improved Forestry Revenues	National Statistics and expert opinion	Estimated uplift to current levels of income	2.1 million
6	Reduced Loss and Damage from Better Flood Prediction	Internationally reported economic costs of floods	Expert judgement (4% improvement) from improved Digital Elevation Models	2.2 million
7	Integration of Marine and Terrestrial NSDI	Expert opinion and International studies	Reduced shipping insurance costs and extra cruise ship visits	2.5 million
	//			

# PROVISIONAL RETURN ON INVESTMENT ANALYSIS

Benefit to Cost Ratio:2.7:1 (Rol of 270%)

 $\bigcirc$ 

- Net Present Value:US\$ 13m
- Project Life Cycle:
- 5 years development
- 7 years operation
- Discount Rate: 6%



## NSDI SOCIO-ECONOMIC ASSESSMENT: UN-QUANTIFIED BENEFITS

- 1) Reduced Number of Land and Property-related Court Cases
- 2) Cost Savings in Infrastructure Design and Construction
- 3) Improved Water Services
- 4) Smarter Development Planning
- 5) More accurate Land Valuation
- 6) Higher accuracy Land Surveys from Re-established CORS Network
- 7) Improved SDG Reporting and Population Census
- 8) Support for Climate Change Adaptation
- 9) Optimized Site Selection

റ്

- 10)Reduced Data Procurement Costs
- 11)Enhanced support for Aviation Industry

# IGIF - NSDI ACTION PLAN

- Developed under the SLDM Project, Approved by UNFAO & GLSC in January 2019 following highly consultative and review period (5 months).
- This document presents an Action Plan, based on the IGIF, for development of a National Spatial Data Infrastructure (NSDI) for Guyana over a 5-year period and outlines its socio-economic benefits.
- The implementation of the action plan will require an indicative level of investment of US\$7.8m for the 5-year period.
- It is a living document!
- 80 pages

 $\square$ 

• Guyana is one of the first countries globally to start implementing the UNGGIM IGIF Cooperative Republic of GUYANA Integrated Geospatial Information Framework

#### Table of Contents

Pre	2face
Tai	ole of Contents
Exe	ecutive Summary
1	Context
2	Country Overview
3.	Geospatial Information in Guyana
4	Business Case for NSDI
5.	Vision
6.	The Integrated Geospatial Information Framework.
7.	Strategic Pathways
8.	Implementation Plan
9	Conclusions and Next Steps
An	nex A: Selected Acronyms
An	nex B: Overview of Data Availability

# ACTION PLAN'S ALIGNMENT TO THE UNGGIM IGIF

 The Action plan sets out 24 key Actions grouped according to the 9 IGIF strategic pathways and addresses the 14 UNGGIM fundamental geospatial data themes

()

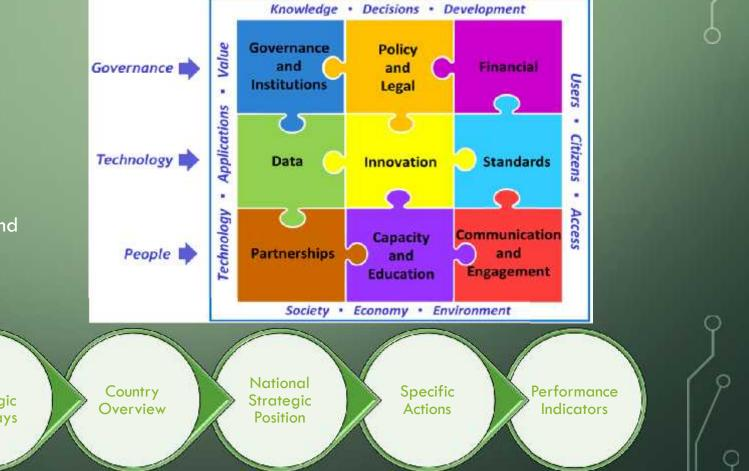
 $\square$ 

 Prioritizes the Actions and identifies KPIs for each Pathway.

Cooperative Republic of GUYANA tegrated Geospatial Information Frame

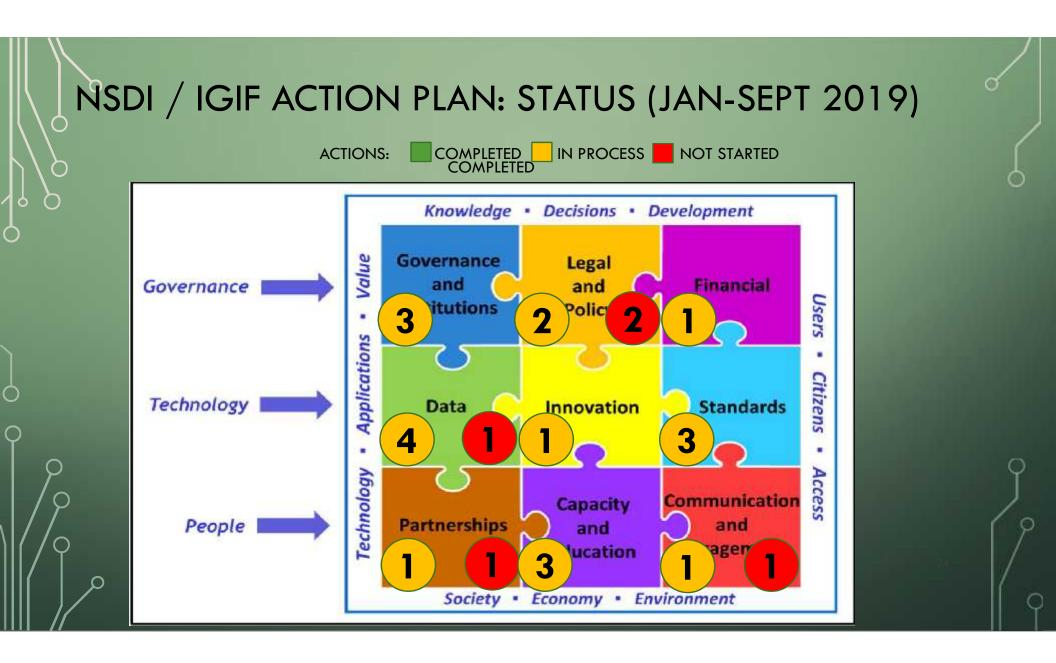
Action Plan

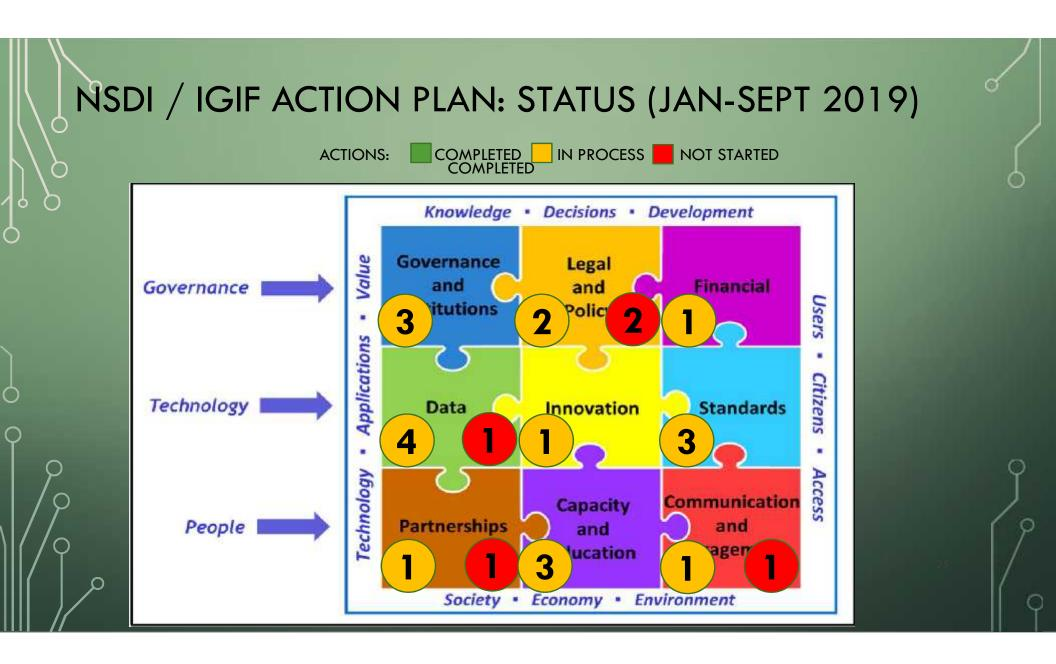
Mainstreaming Sustainable Land Development and Management Project IGIF Strategic Pathways

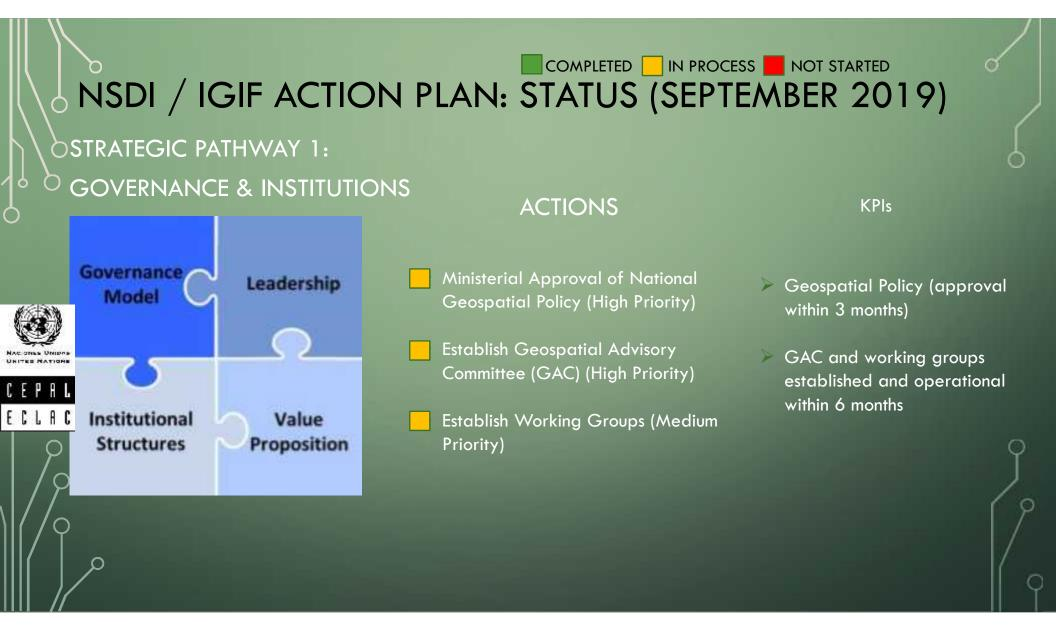


## THE INTEGRATED GEOSPATIAL INFORMATION FRAMEWORK : **IMPLEMENTATION IN GUYANA**

CURRENT STATUS ON IMPLEMENTING IGIF IN GUYANA







# COMPLETED IN PROCESS NOT STARTED NOT STARTED NOT STARTED NOT STARTED NOT STARTED

### OSTRATEGIC PATHWAY 2: POLICY AND LEGAL

С

 $\bigcirc$ 

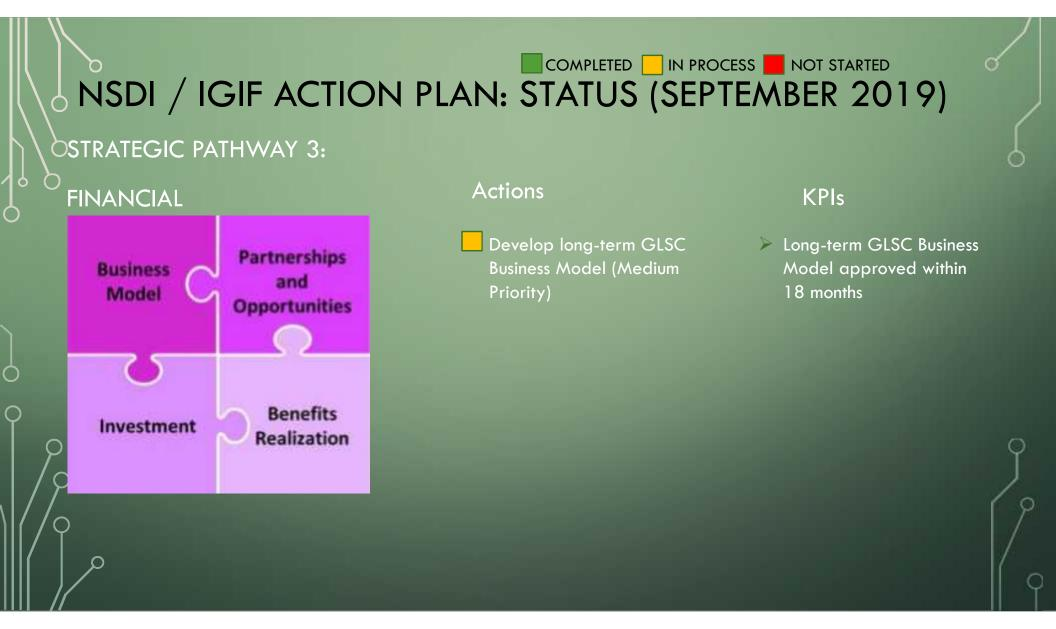


## ACTIONS

- Update Land Surveys legislation to support cadastral upgrading
- Create Data Sharing Agreement (High Priority)
- NSDI Regulations (Medium Priority)
- Data Protection and Pricing and Licensing (Low Priority)

### KPIs

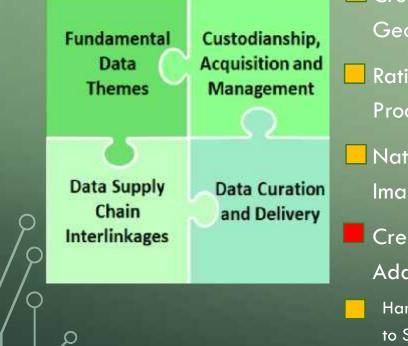
- Update Land Surveys
  legislation within 12 months.
- Data sharing agreement in place and regular operational sharing between 5 organisations within 12 months.
- Regular operational sharing between all major stakeholders within 3 years.



# COMPLETED IN PROCESS NOT STARTED NOT STARTED NOT STARTED NOT STARTED

# OSTRATEGIC PATHWAY 4:

 $\bigcirc$ 



## ACTIONS

- Create National Discovery Geoportal (High Priority)
- Rationalise State Land Leasing Process (Very high Priority)
- National Access to Satellite Imagery (High Priority)
- Create a single National Street Address Database (High Priority)
  - Hardware, Network and Software Needs to Support NSDI (Very High Priority)

#### **KPIs**

- Discovery Metadata database populated with data from 10 key suppliers and openly accessible on the web within 6 months.
- Rationalise State Land Leasing process including new software live within 2 years.
- National street address database operational within 2 years.
  - National coverage of updated topographic base mapping within 5 years.

## Data themes linked to Sustainable Development Goals

	-	15	22	3 2222	4 755.	5.00	1225	7	A STATEL DER TANK BERRE BERRE UND HARRE BER BER VIEW
Addresses		6464	-		*	ģ	<b>Ÿ</b>	*	Geodetic Reference Framework
Addresses	Q	*			- -		т 4	*	Geographical Names
Bldgs and Settlements		Ŧ	1.00	Ť	Ť		*	1.180.0	Addresses
Elevation and depth	-	*	*	*			*	*	
Functional Areas	0	*	*	*	*	*	*	*	Functional Areas
Geographical Names		*	*	*	*	*	*	*	Settlements
Geology and Soils	0		*	*			*	*	Land Parcels
Land Cover/Land Use	0	*	*	*		*	*	*	Transport Networks
Land Parcels	0	*	*		*				Elevation/Depth
Orthoimagery	1		*				*		Population Distribution
Physical infrastructure				*	*		*	*	Land Cover/Use
Population distribution	()	*	*	*	*	*	*	*	Geology/Soils
Transport Networks	0		*	*					Physical Infrastructure
Water	0		*	*			*	*	
Global Geodetic	Ø		*				*	*	Ortho Imagery
Reference Framework									Water
									Utilities 5

## COMPLETED IN PROCESS NOT STARTED NSDI / IGIF ACTION PLAN: STATUS (SEPTEMBER 2019)

### OSTRATEGIC PATHWAY 5: **NNOVATION**

## **ACTIONS**

Guyana Centre of Geospatial Excellence (High Priority)

#### **KPIs**

- Centre of Excellence terms of reference, funding and recruitment plans approved by GAC within 12 months
- Centre of Excellence fully operational within 2 years.

Promoting Innovation and Creativity

Technological

Advances

С

 $\bigcirc$ 

Bridging

Process

Improvement

the Digital

Divide

# COMPLETED IN PROCESS NOT STARTED NOT STARTED NOT STARTED NOT STARTED

# OSTRATEGIC PATHWAY 6:

 $\bigcirc$ 

 $\bigcirc$ 

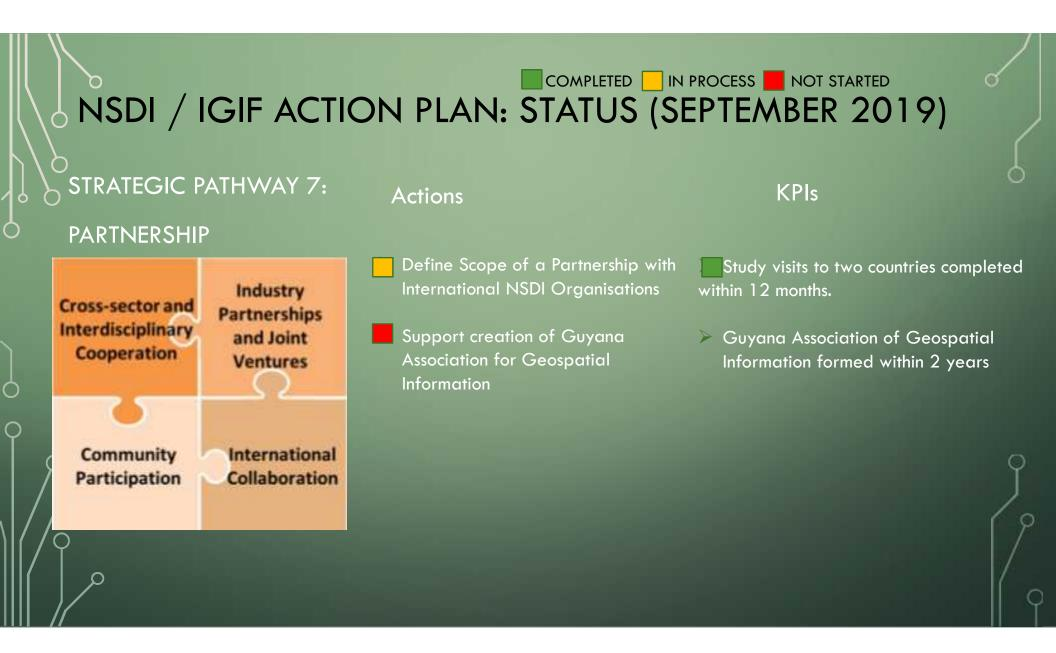


### ACTIONS

- Development and implementation of standards policy (High priority)
  - Discovery Metadata
  - Base Mapping / National Topographic Database
  - Addressing

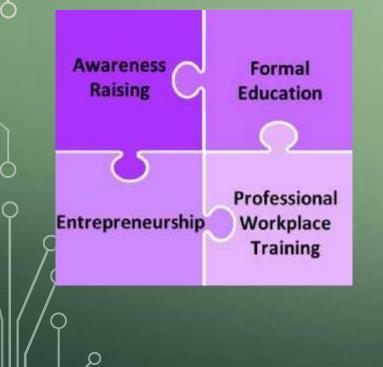
### KPIs

- Street Addressing content standard agreed with 12 months.
- Content standards for 10 fundamental data themes agreed within 3 years.



# COMPLETED IN PROCESS NOT STARTED NOT STARTED NOT STARTED NOT STARTED NOT STARTED

# STRATEGIC PATHWAY 8:

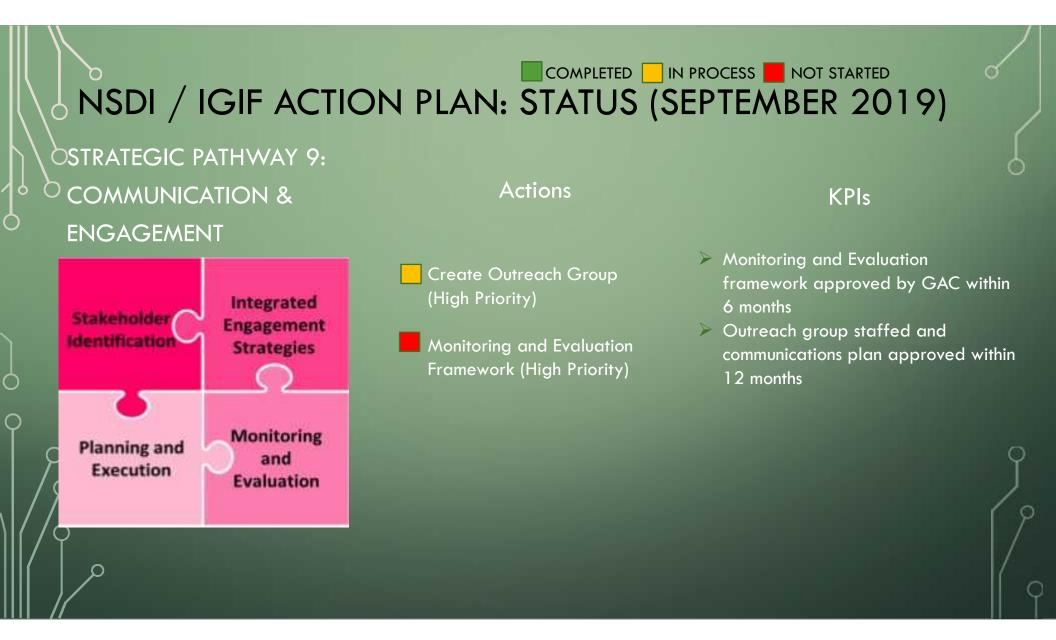


### ACTIONS

- Consolidate National Geospatial and Land Administration Capabilities at Tertiary Level (High Priority)
- Geospatial Information in the School Curriculum (Medium Priority)
- Foster Geospatial Entrepreneurship (Medium Priority)

### **KPIs**

- GIS Laboratory at University of Guyana opened within 12 months
  - 3 new geospatial topics within senior school curriculum within 2 years
  - Land management and land valuation courses graduating students within 3 years



## THE INTEGRATED GEOSPATIAL INFORMATION FRAMEWORK : **IMPLEMENTATION IN GUYANA**

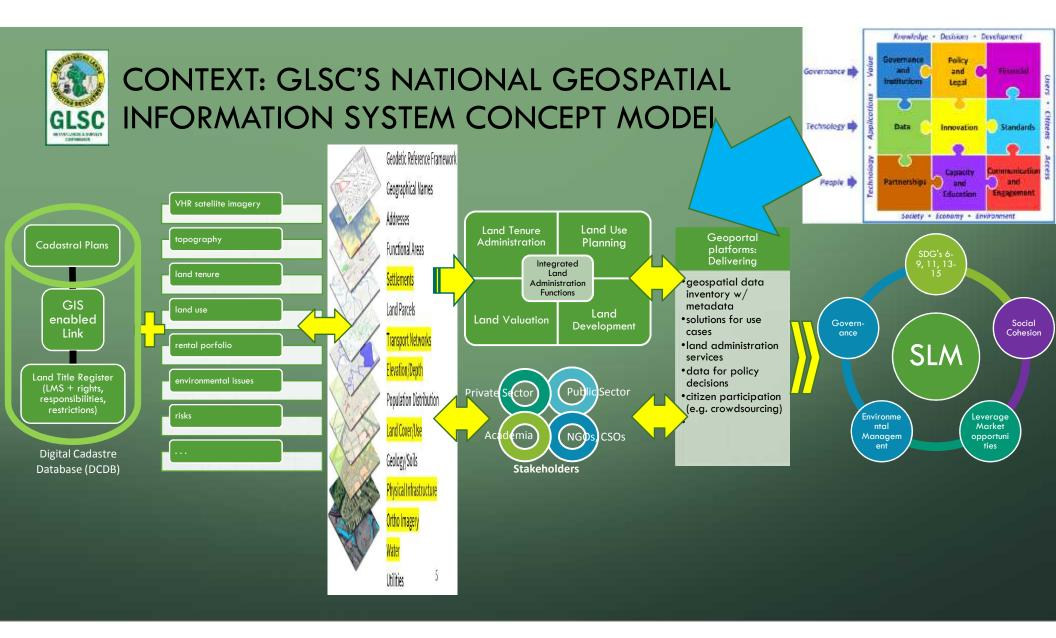
REFLECTIONS

 $\mathbf{n}$ 

 $\square$ 

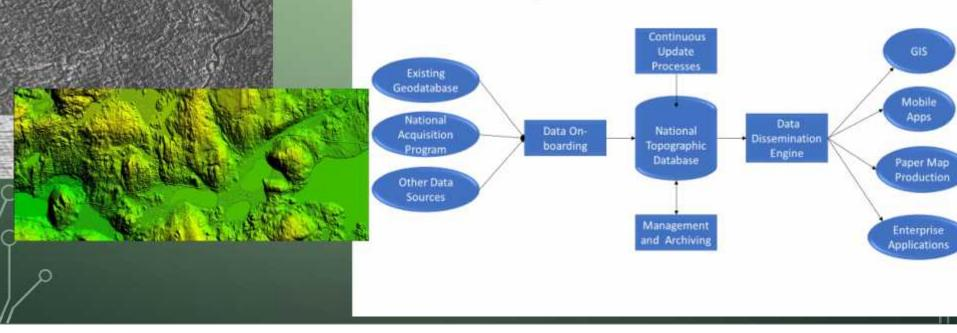
## **REFLECTIONS ON THE IGIF IN GUYANA**

- Incorporation of IGIF began in Guyana (July 2018 with ECLAC workshop, Sept. 2018 with start of NSDI diagnostic) before and right after formal adoption of IGIF Part 1: Overarching Strategic Framework (August 2018) and without reference to IGIF Part 2: Implementation Guide.
- 2. IGIF Strategic Framework proved to be a useful, potent and easily communicated tool to lay out an approach to a daunting national project the NSDI



# REFLECTIONS ON THE IGIF I N GUYANA

3. Provided an opportunity to 'leapfrog' to innovations that will drive digital transformation (e.g. creating the national topographic database not just updating base mapping)



## NTDb Conceptual Architecture

## **REFLECTIONS ON THE IGIF I N GUYANA**

4. Significant gaps in capacity and education relating to geospatial sector have been highlighted and are being addressed. Partnerships are being sought in academic and technical areas.

- Creation of NSDI Geoportal using open source technology;
- Acquiring, assessing, consuming, managing OE data like LiDAR

## **REFLECTIONS ON THE IGIF I N GUYANA**

 $\bigcirc$ 

5. A convergence of a legally mandated institutional leader (led by a champion), political support and international partnerships (Norway, UNFAO, UNGGIM, ELCLAC) made this journey possible so far.

- Challenge will be to sustain such a recipe and at the same time rapidly innovate and build capacity to adopt to the inevitable changes in the ingredients.

# MUCHAS GRACIAS! PREGUNTAS?

**Kaieteur Falls** 







Guyana Lands and Surveys Commission
 Email: ceooffice@glsc.gov.gy
 Website: http://www.glsc.gov.gy